Unveiling the Geological Wonders of Southeastern Arabia: A Geotrekking Adventure

Uncover the Secrets of Earth's Past through Geotrekking

Geotrekking, a harmonious blend of hiking and geology, offers a unique and captivating way to explore the intricate tapestry of our planet's history. By venturing into the heart of geological landscapes, we can decipher the stories etched in rocks, decipher the forces that shaped our planet, and gain a profound appreciation for the Earth's dynamic past.

Southeastern Arabia, a region brimming with geological diversity, beckons adventure-seekers and nature enthusiasts alike. From the towering heights of the Hajar Mountains to the enigmatic depths of the Rub' al Khali desert, this region unveils a treasure trove of geological wonders.



Geotrekking in Southeastern Arabia: A Guide to Locations of World-Class Geology (Special Publications Book 65) by Benjamin R. Jordan

| | | , , , |
|----------------------|----|-----------|
| ★★★★ ★ 4.6 c | οι | It of 5 |
| Language | : | English |
| File size | ; | 6062 KB |
| Text-to-Speech | ; | Enabled |
| Screen Reader | ; | Supported |
| Enhanced typesetting | : | Enabled |
| Word Wise | : | Enabled |
| Print length | ; | 257 pages |
| Lending | ; | Enabled |
| | | |

DOWNLOAD E-BOOK

A Journey Through Time: Geological Highlights of Southeastern Arabia

Embark on a geotrekking expedition through southeastern Arabia and witness firsthand the geological forces that have shaped our planet over eons. Explore ancient rock formations that whisper tales of volcanic eruptions, tectonic shifts, and the relentless forces of erosion.

1. Jebel Shams: The Sun Mountain

Towering over the Hajar Mountains, Jebel Shams, meaning "Sun Mountain," rightfully earns its name as the highest peak in Oman. Ascend to its summit and marvel at the awe-inspiring panorama that unfolds before you. Gaze across deep gorges, rugged cliffs, and ancient lava flows, each a testament to the geological upheavals that have shaped this landscape.

2. Wadi Nakhr: A Geological Canvas

Step into the heart of Wadi Nakhr, a mesmerizing canyon carved by the relentless power of water. Stroll along its winding path and admire the intricate rock formations, each layer revealing a chapter in the geological history of southeastern Arabia. Discover ancient marine fossils embedded within the canyon walls, remnants of a time when this region was submerged beneath the ocean.

3. Rub' al Khali: The Empty Quarter

Venture into the enigmatic depths of the Rub' al Khali, one of the largest sand deserts in the world. Amidst the vast expanse of undulating dunes, uncover ancient geological formations that have been sculpted by the wind's relentless dance. These wind-carved wonders, known as yardangs, stand as silent witnesses to the relentless forces that have shaped this desert landscape.

4. Salalah Plain: A Natural History Museum

Escape to the verdant Salalah Plain, a haven of geological and natural wonders. Stroll amidst ancient frankincense trees, their gnarled trunks bearing witness to centuries of human history. Discover fossil-rich outcrops that unveil the region's rich geological tapestry, revealing a time when this region was home to a diverse array of flora and fauna.

5. Masirah Island: A Geological Tapestry

Set sail to Masirah Island, a sanctuary of geological wonders. Explore its rugged coastline, teeming with sea turtles, and discover ancient rock formations that have been shaped by the relentless forces of the ocean. Unearth fossilized seashells embedded within the island's cliffs, remnants of a time when this land lay submerged beneath the waves.

Immersive Geotrekking Experiences

Embark on guided geotrekking tours led by expert geologists, unlocking the secrets of southeastern Arabia's geological heritage. Trek through captivating landscapes, decipher the stories etched in rocks, and gain a deeper understanding of the Earth's dynamic processes.

1. Oman Geotrails

Join Oman Geotrails, a pioneering geotourism company, and embark on a journey through the geological wonders of Oman. Explore hidden trails, uncover ancient geological formations, and delve into the region's rich cultural heritage.

2. Mountain Heights


Partner with Mountain Heights, a renowned adventure tour operator, and conquer the towering peaks of the Hajar Mountains. Traverse challenging terrains, discover awe-inspiring geological formations, and witness firsthand the power of nature's artistry.

Unveiling the Geological Treasures of Southeastern Arabia

Southeastern Arabia stands as a living geological museum, a testament to the Earth's dynamic past. Through geotrekking, we can unravel the stories etched in its rocks, decipher the forces that have shaped our planet, and gain a profound appreciation for the beauty and complexity of our natural world.

Embrace the spirit of adventure and embark on a geotrekking journey through southeastern Arabia. Uncover geological wonders, immerse yourself in the region's fascinating geological history, and create memories that will last a lifetime.

Embark on your geotrekking adventure today and discover the captivating geological tapestry of southeastern Arabia, where every step unveils a new chapter in the Earth's remarkable story.




Geotrekking in Southeastern Arabia: A Guide to Locations of World-Class Geology (Special Publications Book 65) by Benjamin R. Jordan

+ + + + 4.6 out of 5Language: EnglishFile size: 6062 KBText-to-Speech: EnabledScreen Reader: SupportedEnhanced typesetting : Enabled


Word Wise Print length Lending : Enabled : 257 pages : Enabled





Rediscover the Old Testament with a Captivating Graphic Novel

Prepare to embark on an extraordinary literary journey as you dive into the pages of Brick Bible Presents: New Spin on the Old Testament. This captivating graphic novel...



The Christmas Story: The Brick Bible for Kids

LEGO® Bricks Meet the Nativity Prepare your children for the magic of Christmas with The Brick Bible for Kids: The Christmas Story. This beloved...